secondary

entrance

Proposed Aerial View & Existing Playground Plans







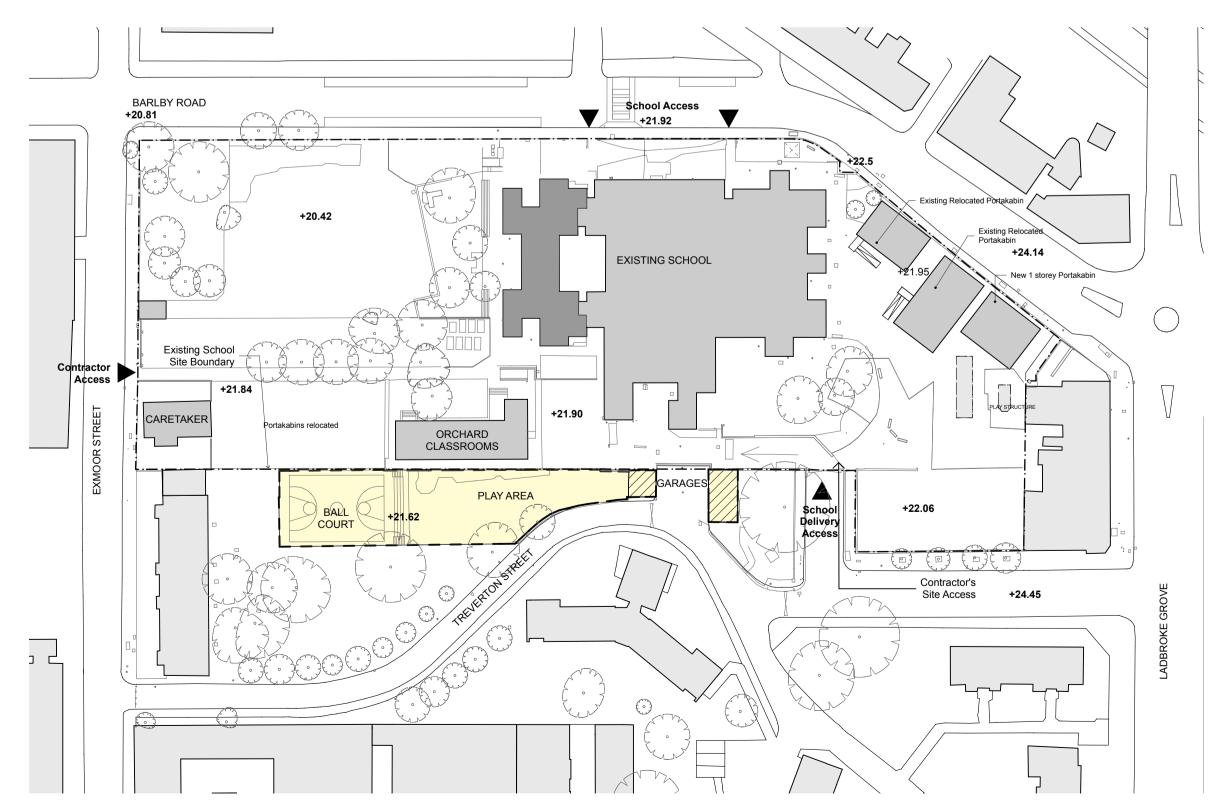
The Royal Borough of Kensington and Chelsea is building a new school between Barlby Road and Treverton Street for Barlby Primary School, and a new Special School. The new Barlby Primary School will have its main entrances from Treverton Street as it is a less busy road. This will mean that the existing play spaces will need to be moved.

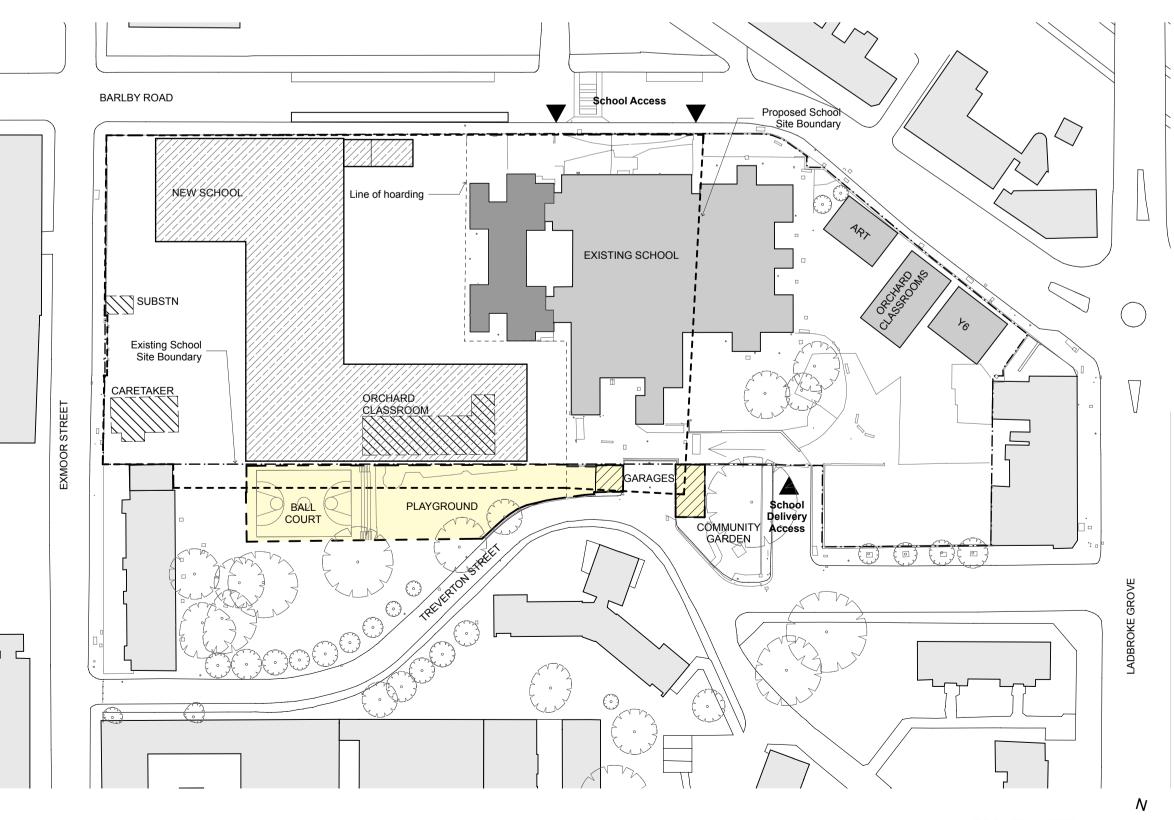
We are consulting with residents on the Treverton Estate about the layout of the new and relocated facilities. We expect to construct the new facilities before removing the existing ones.

We are proposing expanding the community gardens, replacing the ball court with one of the same size and upgrading the playground equipment within a play area. The spaces between are to be landscaped with seating and plants. The new play and community spaces will complement the new schools and surrounding area to benefit both schoolchildren and residents alike.

Although the 6 existing garages on the site will have to be removed from July 2020, we will consult with the users of these garages about replacement garages or parking arrangements.

Birds eye viw from Exmoor Street and Treverton Street Corner





Illustrated plan of proposed Treverton Street activity areas



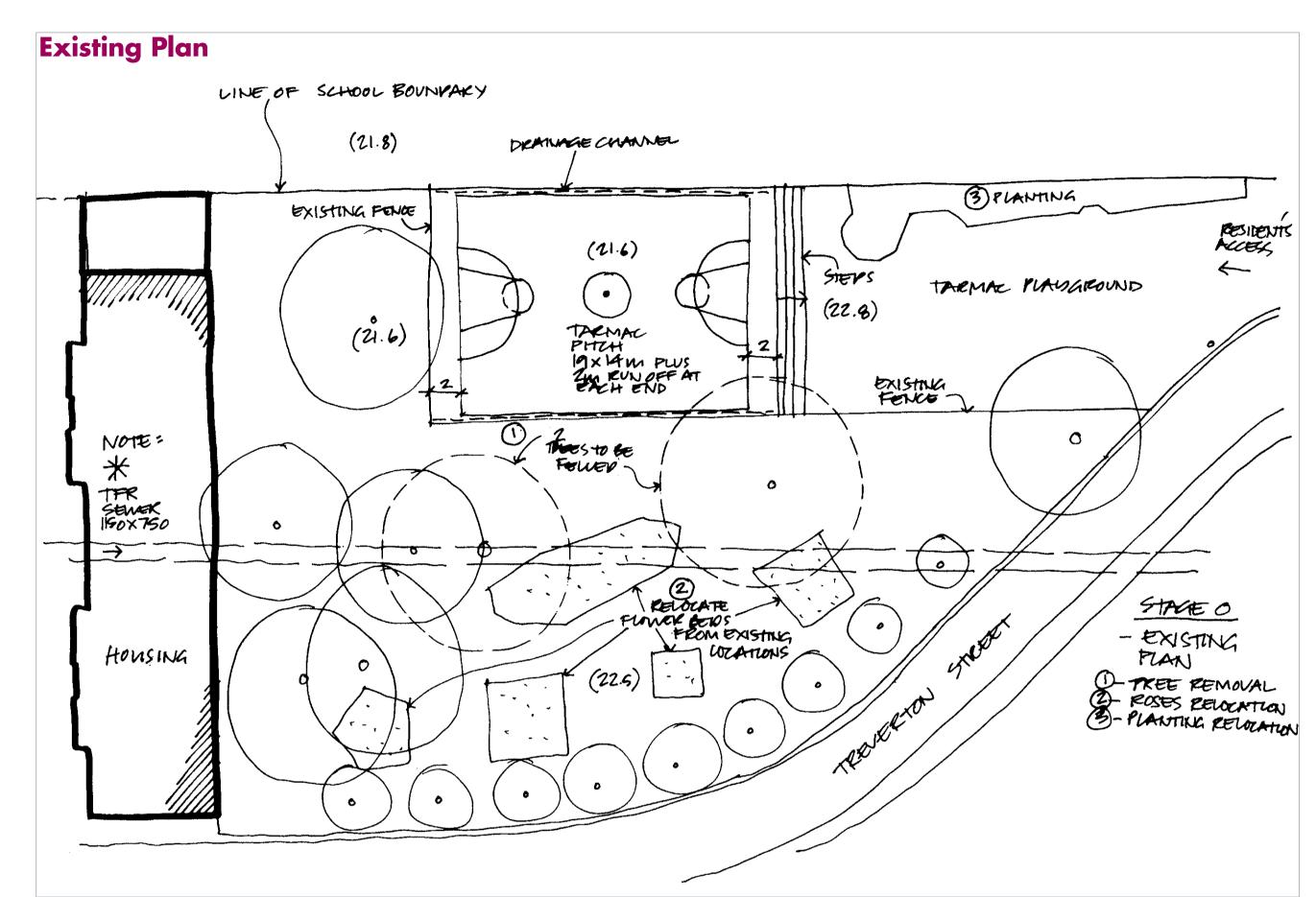


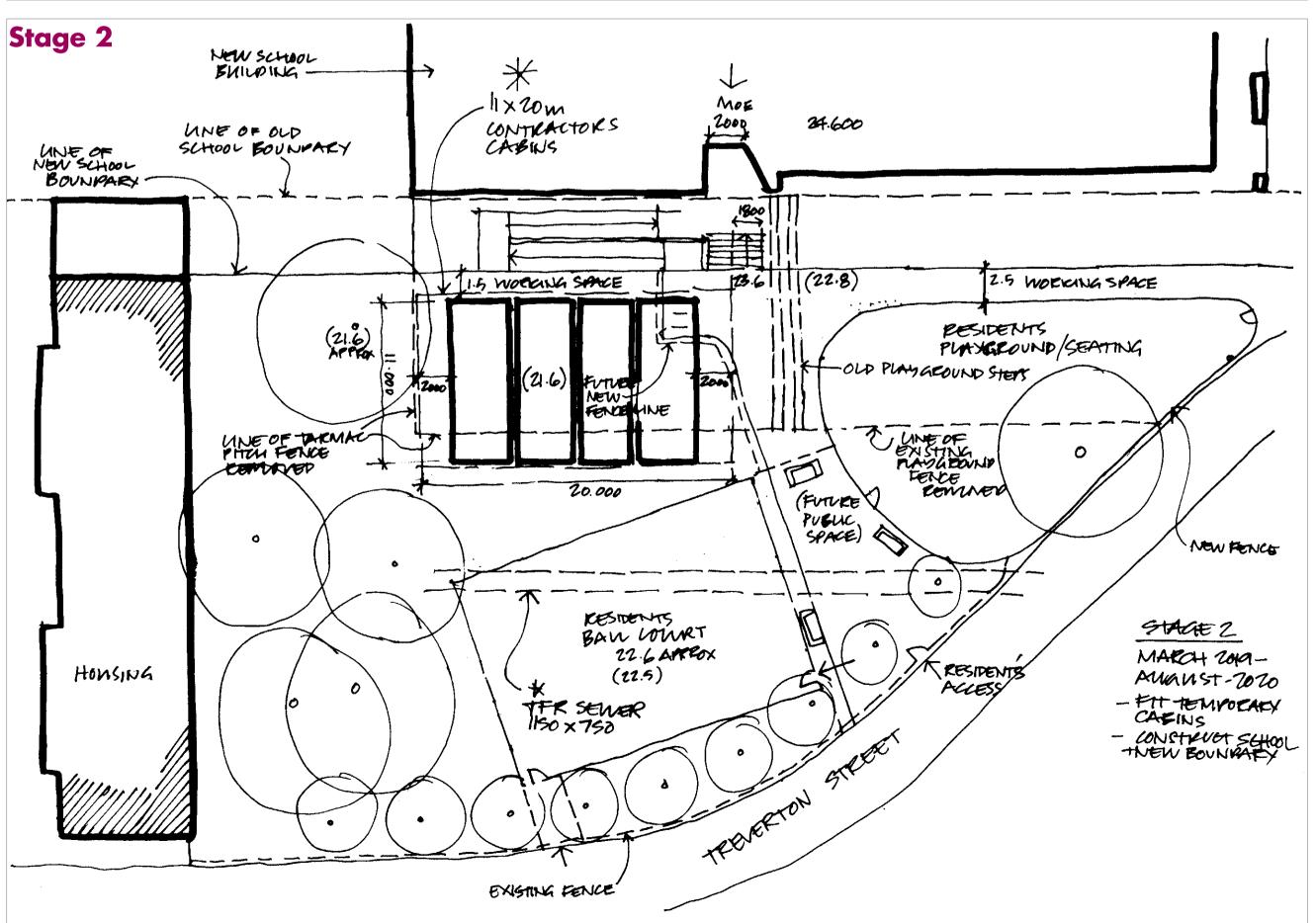
areas

AND CHELSEA BARLBY ROAD **Raised** School visitor's playground to New school building 6,666 F entrence with Special school 6,680 playground New school receptify thick and Cycle racks **New 1.2m fence** ramps and steps Parent's and **Additional** Community Existing school garden vehicle access School boundary nursery Cycle store playground children's growing area entrance Special School Circulation Special School rooms Special School wet rooms Catering / Shared circulation Existing Trees (surveyed) Plant - External Plant - Internal (warm) Existing school footprint EE G-413 Existing school perimeter +21.1 Proposed schools perimeter ₹24.6 +24.6^{S1-L} + 21.09 Existing level (8) Maximum occupation (refer to Etude studies for +21.09 Proposed level [HO] Door with Hold-Open device TW Teaching Wall +23.8 [FC] Fire-curtain (TW) (AV) Infrastructure only C1-01 Shared Kitchen 92 m² Refer to consultants information for Landscape, Structures, Civils, Services and Acoustic proposals +21.6 +23.2 Barrier or To Exmoor Street Flower beds **Vehicle barrier** To Ladbroke Existing 1.2m New resident's New resident's **Treverton Tower bollards** playground / seating area with ball court with **Grove** 3.6m fence 1.2m fence Key: New resident's

FF G-413

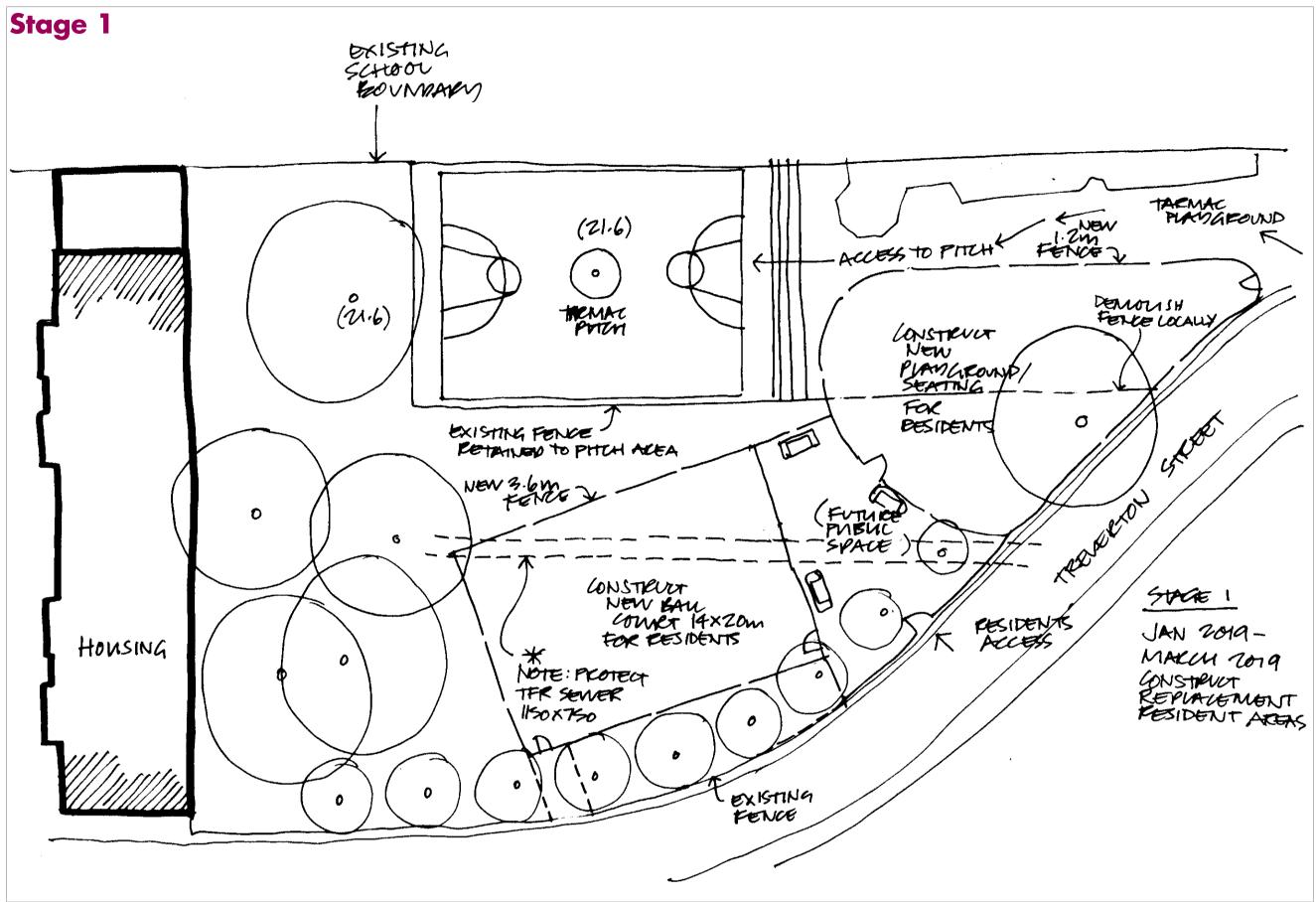
Phasing Plans

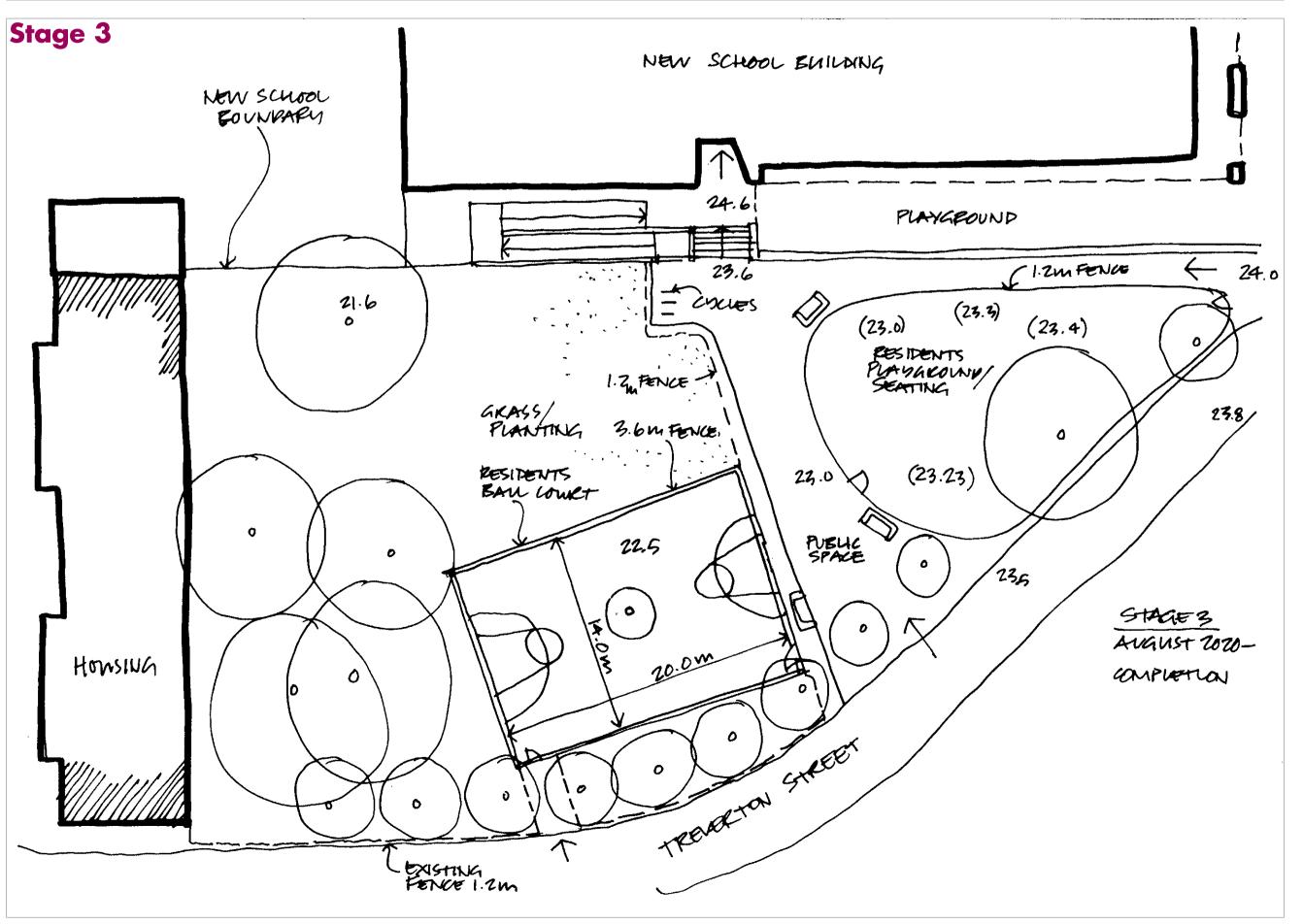












Landscape and Play Equipment

































Reference Images for Ball court and Playground













Playgrounds & Seating

















Street Views













View of Special School façade at Barlby Road and Exmoor Street corner, looking East



View of Barlby Primary School façade and pupil entrance on Treverton Street



View of Barlby Primary School façade from southwest corner